

GOVERNOR'S COMMISSION RECOVERY, REBUILDING, RENEWAL

CNU CONGRESS FOR THE NEW URBANISM



Mission Statement

- •The Commission is advisory in nature. The final decisions on implementation will almost exclusively be made by local officials and private investors, not Jackson or Washington.
- The Governor's Commission focuses on giving local leaders access to ideas and information that will help them decide what their region will look like five, ten, even twenty or thirty years from now.



Renewal Forum

- Governor Barbour invited teams of highly qualified local and out-of-state professionals to work with community leaders to design and plan for the Gulf Coast.
- Held in Biloxi on Oct. 12 17
- Draft proposals presented Oct. 17, final proposals and supporting materials delivered Nov. 1 Nov. 30

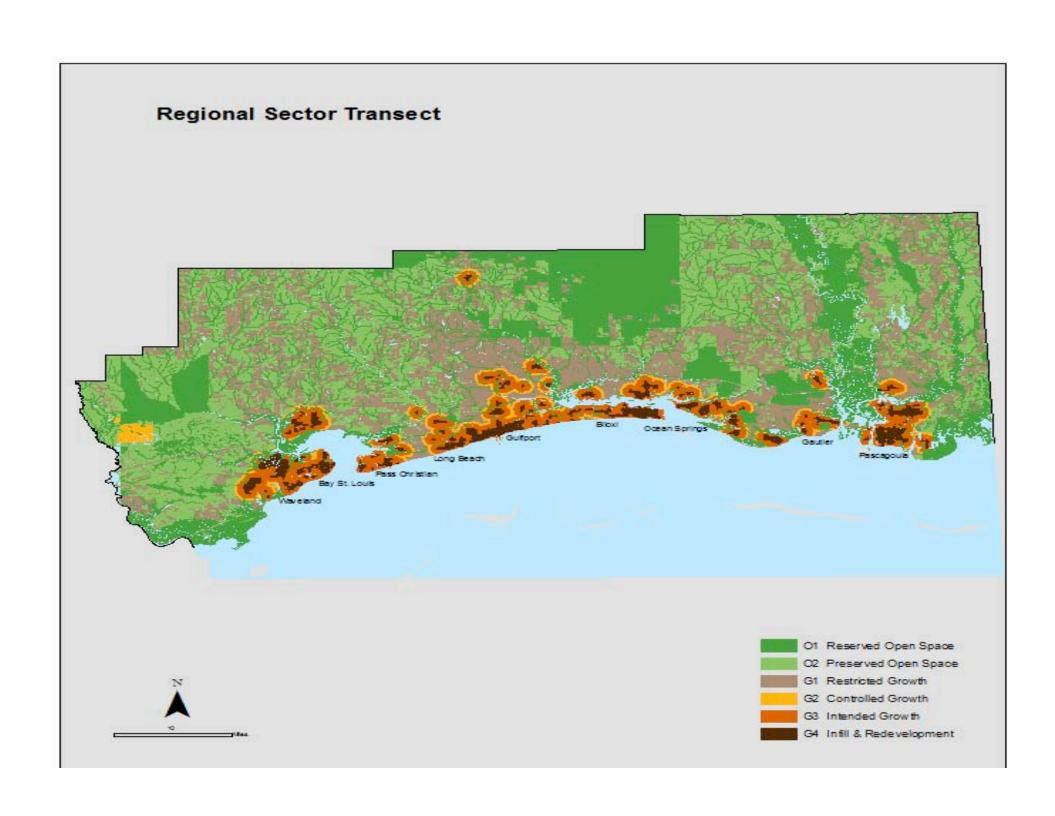


Regional Strategies Supporting Local Visions

Regional Planning Team: Eliot Allen Geoffrey Anderson Harriet Tregoning Economic Team:
John Chamberlain
Daniel Slone
Peter Werwath
Robert Gibbs

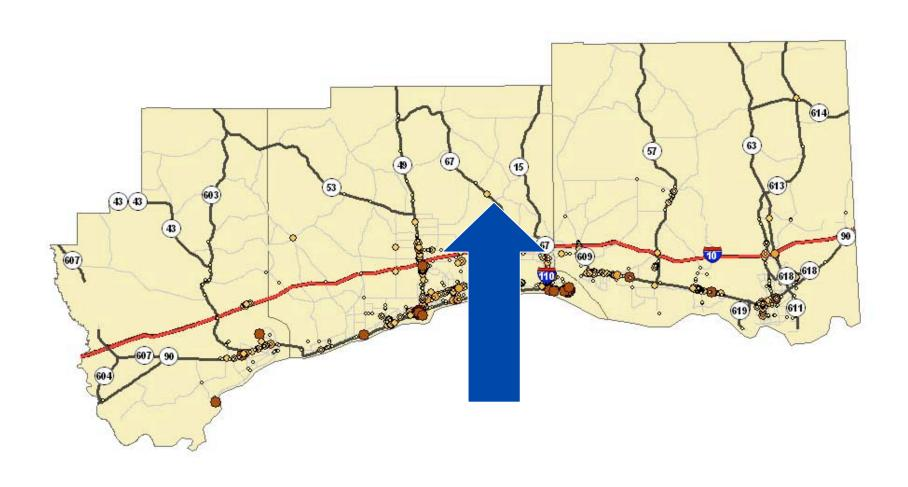
You Have Choices

- We believe in a Stronger, More Resilient and Prosperous Gulf Coast
- What, Where and How to Rebuild
- Plans for Towns...
 - Supported?
 - Or deterred by Regional Decisions?



Economic Center of Gravity:

At a Tipping Point?



Key Coastal Employment Clusters



Make The Coastal Economy Stronger Than Ever


- Accentuate 11 towns with individual personalities
 - Some anchored with casinos, military/gov't contracting or shipbuilding
 - Some with eco-tourism, arts or water sports
- But diversify all towns
 - Heritage tourism and conventions
 - Attractive to retirees
 - Manufacturing located carefully
- Economic Center of Gravity
 - "Main Streets" have moved traffic is on arterials
 - Housing and retail may re-locate north (not necessarily due to Katrina)
 - Could consolidate retail in downtowns

Proposals

- Physical and policy options that enhance the vitality and impact of key industries (gaming, eco-tourism, government/military, shipbuilding, maritime trade and services)
- Ideas for infrastructure investments that support the renewed vitality of the 11 towns
- Ways to shorten the time needed to:
 - return people to their homes and businesses
 - create more development certainty
 - build more economic value

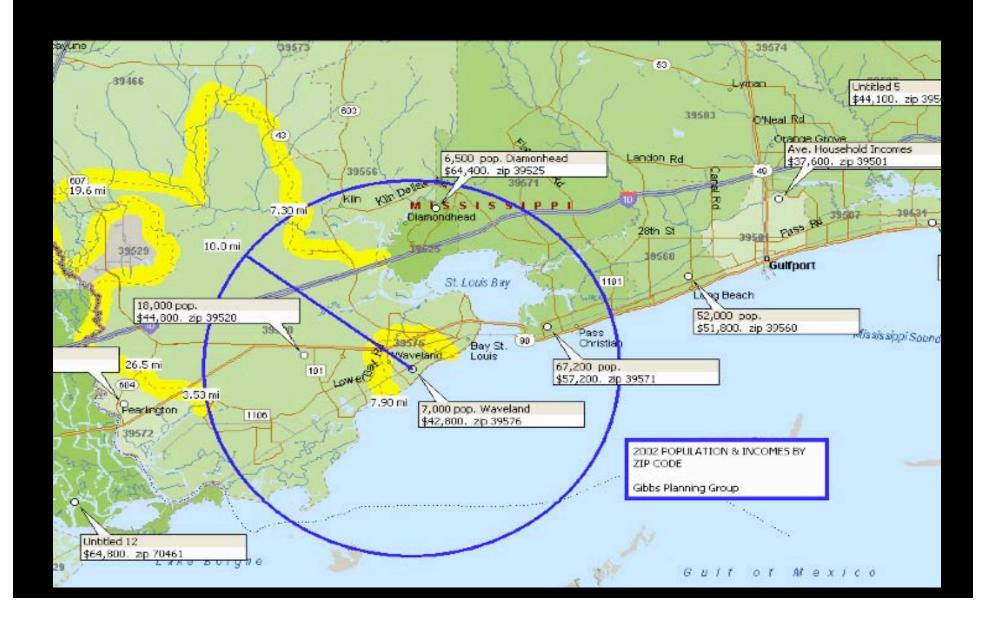


Retail is Gravitating

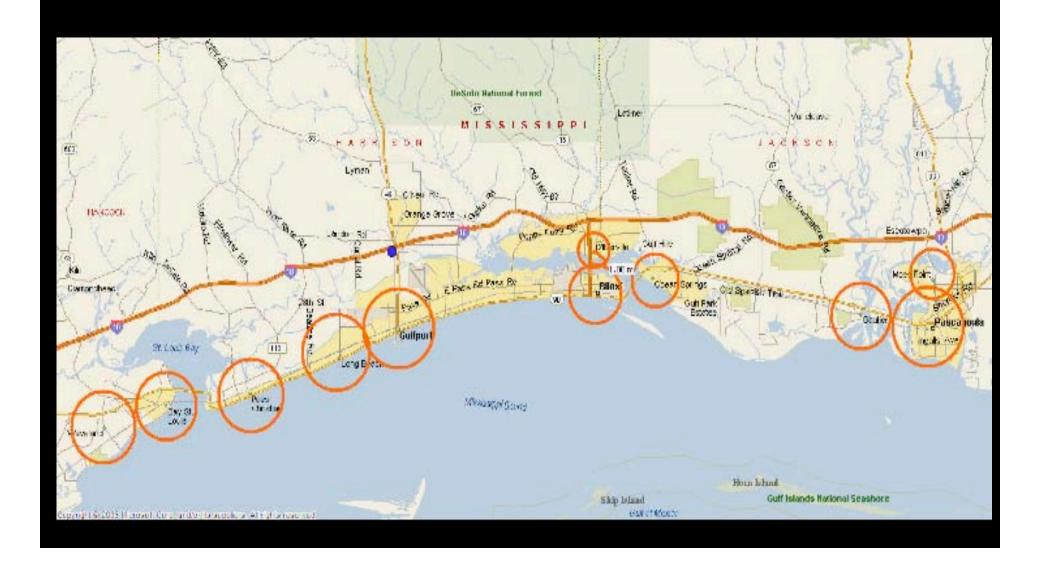




But Households and Income could support...



Community supported Retail is viable in coastal towns




WAVELAND



Primary Trade Area: 2 miles, 8,800 people, 4,200 households, Ave household Income: \$43,200. *Secondary Trade Area*: 5 Miles, 22,000 people, 4 million tourists

Retail Category	Historic Downtown	Highway 90	Neighborhoods
Corner Store: food, beverage, staples		3000 sf	2500 sf
Convenience Center: Food, Banks, Cleaning, Carry-out, Coffee.	12,000 sf		
Neighborhood Center: Grocery Store, Hardware, Video, Restaurant, Bank, Apparel			
Community Center: Discount Dept. Store, Home Supply, Sporting Goods, Office, Restaurants, Books		300,000 sf	
Lifestyle Center: Apparel, Home Furnishings, Cinema, Books, Restaurants			
Regional Retail: Fashion Dept. Stores, Apparel, Restaurants, Home, Books.			
Restaurants & Art Galleries	12,000 sf	4000 sf	2500 sf



The Potential

Top Walking Cities in Mississippi:

#1 Biloxi

#8 Gulfport



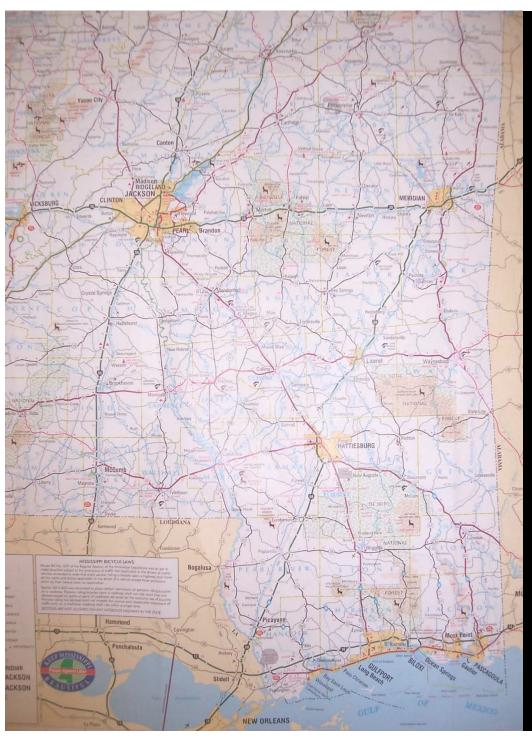
Car use on the MS Gulf Coast:

- 75 to 80 % drive alone to work less than the US averages
- 12 to 15 % carpool to work <u>higher than</u> the US averages

Transit and the MS Gulf Coast Less than 1% use transit to get to work

The transit market is woefully under served

This suggests that the need and the potential for transit is high



The Transport Agenda: Post Katrina

- Getting to the Gulf
- Regional Connections
- Linking the Gulf Communities
- Getting around town
- Rebuilding and renewing communities
- Walkability and the human scale environment
- The creation of good places
- Complement car travel with choice

Meridian Angelia Jackson Mississippi Alabama Rail Connections Hattiesburg Louisiana Baton Rouge Gulfport Inter-Regional Rail ----- Existing New Orleans ----- Proposed Interstate Hwy











Transit Costs

• Bus Rapid Transit
Regional Connector

\$5-10 million/mile Stations every 1/2 -2 mile

• Streetcar/Trolley
District Circulator

\$10-15 million/mile Stations every 1/4 -1/2 mile

Light Rail
 Regional Connector


\$45-50 million/mile Stations every 1-2 miles

Heavy Rail
 Regional Connector

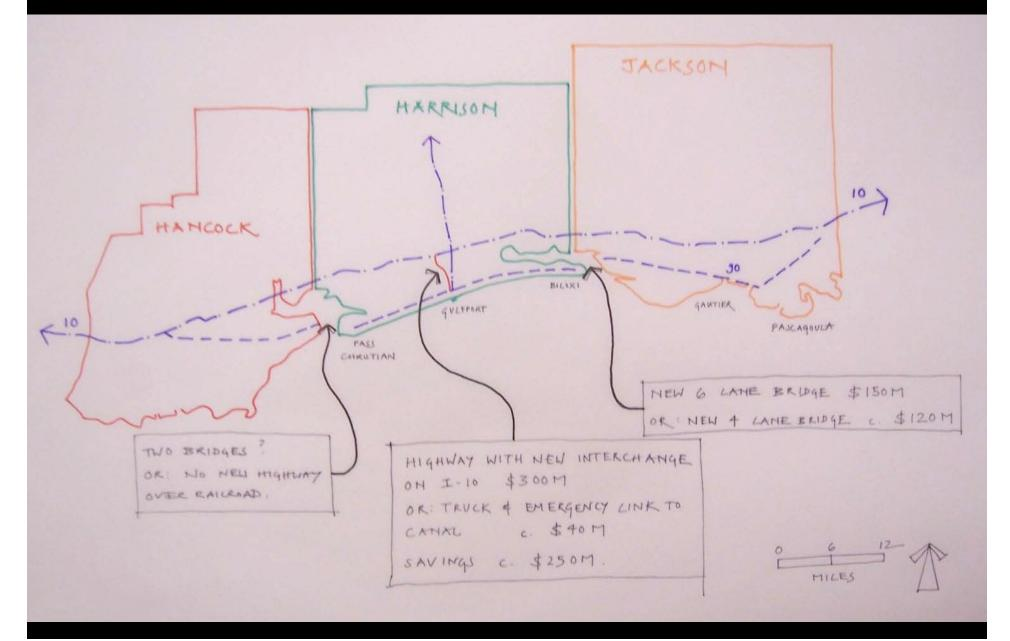
\$100 million/mile Stations every 1-2 miles

Commuter Rail
 AM/PM Long Distance Connector

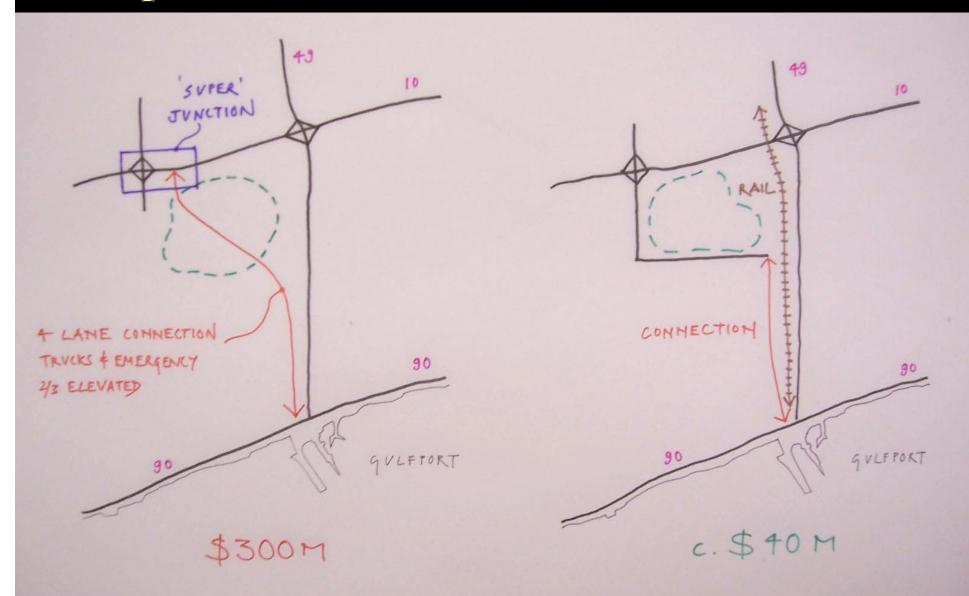
\$20-40 million/mile
Stations every 2-5 miles



Transportation Projects – Questions?



Gulfport Connections





Beach Boulevard



Reconnecting the Mississippi Gulf Coast

- Access to the Gulf: for residents and visitors
- Re-stitching together of the Gulf Communities
- Getting around transit and streetcars a world class system
- Walkability
- Cycling
- A human scale environment community
- Re-connection to the water: Beach Boulevard

Protecting and Enhancing the Unique Mississippi Gulf Coast Environment

- Enhance the quality of your World class landscape
- Turn the debris into an opportunity
- Promote health and affordability by building "green"
- Reduce the cost of growth by lengthening infrastructure life
- Diversify economy to grow and compete globally
- Have a great environmental story to tell

Enhance the quality of the Mississippi Gulf's world class landscape



- •Reduce/eliminate wastewater discharges into bay
- •Address failed septic systems
- •Native plantings and reserves

Turn the debris into an opportunity





- 30,000,000 cu.yard exceeds landfill capacity
- Opportunities for creative salvage and recycling
- Concrete slabs can become fish habitat
- Sort rubble to create stable fill to raise grades

Coding for the Future

Rebuilding communities with character, value

Types of Codes

- Zoning Codes (Use/Form)
- Building Codes (Safety)
- Architectural Codes (Design)

Note: All requirements in this Table are subject to calibration for local context.

CLD

TND

RCD

TOD

By Right

By TDR

HW & RR

BV

SR

RS

55 & AV CS & AV

Rear Lane

Roar Alley

Passage

Bicycle Trail Bicycle Lane

Bicycle Route

Path

Park

Green

Square

Plaza

Playground

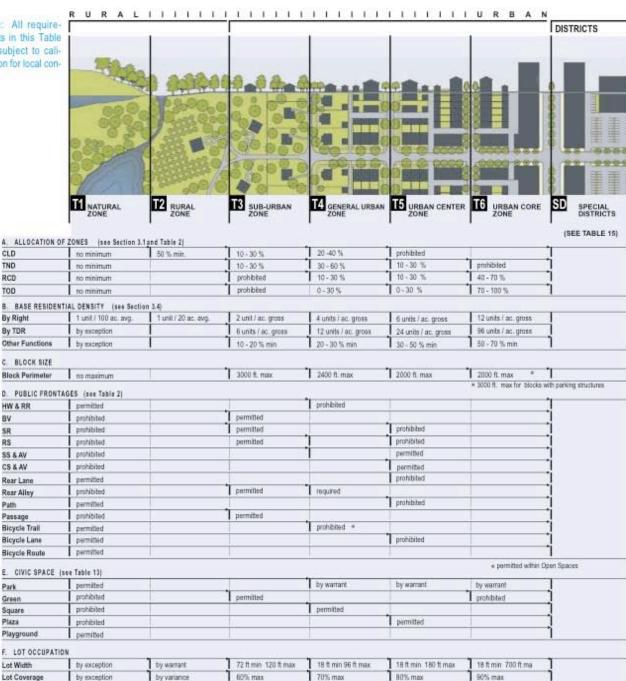
Lot Width


Lot Coverage

Other Functions

C. BLOCK SIZE

Block Perimeter





A PATTERN BOOK for GULF COAST NEIGHBORHOODS

