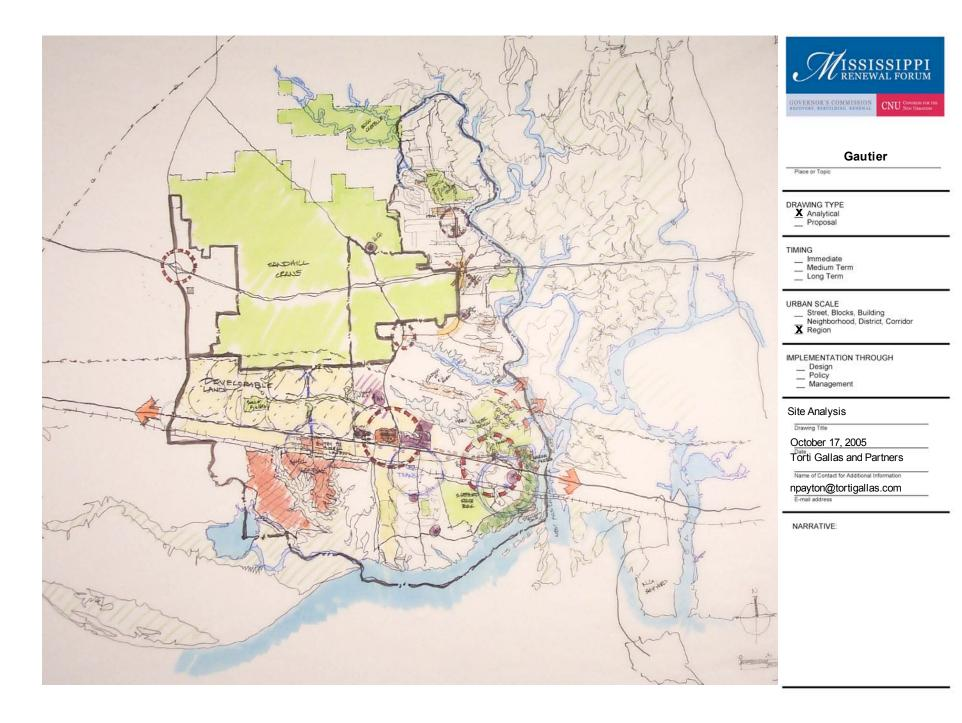


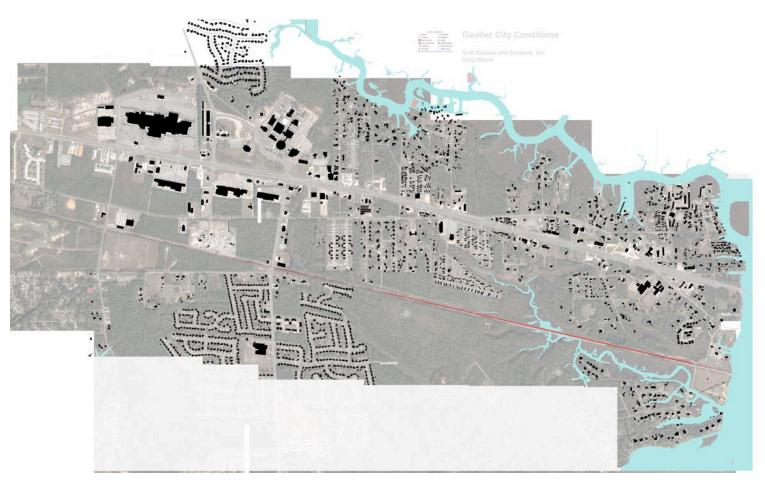
Murphy Antoine Greg Moore

> Civitech, Inc. Tony Sease

Tolar, Lebatard, Denmark, Architects, PLLC Bruce Tolar Jeff Elder

> Greg Cantrell, Inc. Frank Burandt







Place or Topic

DRAWING TYPE

X Analytical
Proposal

#### TIMING

- \_\_ Immediate \_\_ Medium Term \_\_ Long Term

URBAN SCALE
Street, Blocks, Building
Neighborhood, District, Corridor
Region

#### IMPLEMENTATION THROUGH

- Design
  Policy
  Management

#### Figure Ground Analysis

Drawing Title

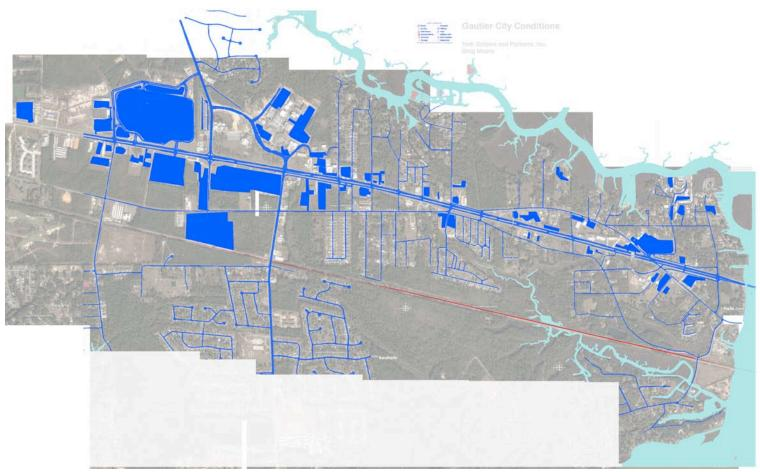
October 17, 2005

Torti Gallas and Partners

Name of Contact for Additional Information

npayton@tortigallas.com

E-mail address





| Place or Topic |  |  |  |
|----------------|--|--|--|
|                |  |  |  |

DRAWING TYPE

X Analytical
Proposal

#### TIMING

- \_\_ Immediate \_\_ Medium Term \_\_ Long Term

- URBAN SCALE
  Street, Blocks, Building
  Neighborhood, District, Corridor
  Region

#### IMPLEMENTATION THROUGH

- Design
  Policy
  Management

#### Impervious Service Analysis

Drawing Title

October 17, 2005

#### Torti Gallas and Partners

Name of Contact for Additional Information

#### npayton@tortigallas.com

E-mail address



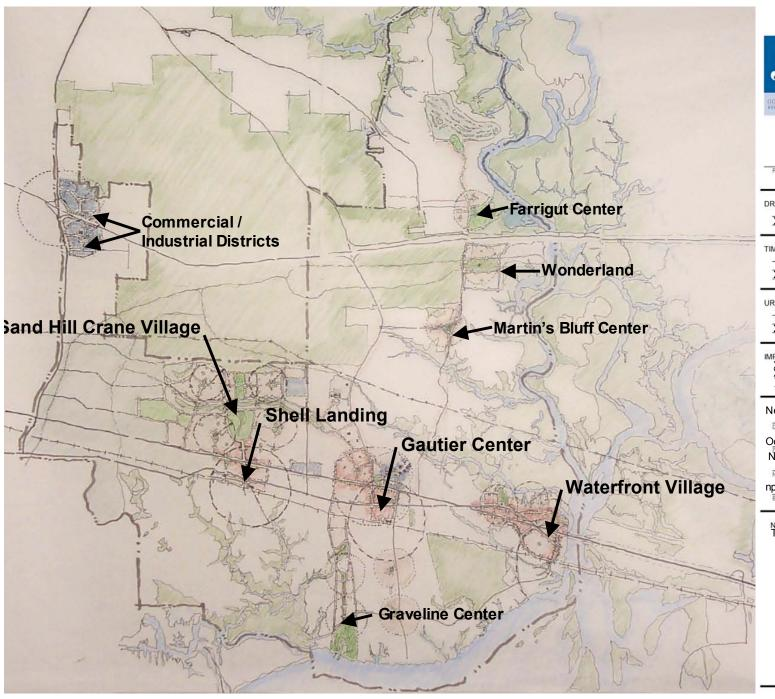
# **Recommended Strategic Actions**

- •Develop shoreline in a manner consistent with the community's ecotourism goals.
- Create a viable Town Center;
- Establish new neighborhood centers,
- •Provide greater connectivity between new centers, proposed light rail stops and US-90.
- •Preserve and enhance and expand park lands to provide public access to water
- •Redevelop De La Pointe into a main street adjacent to the City Park
- Provide industrial and commercial development opportunities at I-10 and US-57



# **Recommended Strategic Actions**

- •Gautier Center: Mall retrofit, frontage for the community college campus, Mullet Festival Town Common, light rail stop
- •Graveline Center and connection to public park on Mississippi Sound
- Farrigut Neighborhood Center
- •Ward 5 (north side): New connectivity and infill
- •New T.O.D./ greenfield development connected to Shell Landing
- •Greenway engagement with Sand Hill Crane Park





Place or Topic

DRAWING TYPE

Analytical Proposal

#### TIMING

Immediate Medium Term

X Long Term

URBAN SCALE
Street, Blocks, Building
Neighborhood, District, Corridor

#### IMPLEMENTATION THROUGH

X Design X Policy Management

#### Neighborhood Structure

Drawing Title

October 17, 2005

Neal Payton

#### npayton@tortigallas.com

NARRATIVE: Three potential villages made up of several neighborhoods each, have been identified for development along the proposed light rail line, while additional neighborhood center are possible in the north and south. This structure proposes infilling existing areas, and redevelopment of the shopping mall

## **Gautier Center**



#### Gautier

Place or Topic

#### DRAWING TYPE



#### TIMING

\_ Long Term

URBAN SCALE
Street, Blocks, Building
X Neighborhood, District, Corridor \_ Region

IMPLEMENTATION THROUGH X Design
Policy

\_\_ Management

#### Sketch of "Fish Camp" Village

Drawing Title

October 17, 2005

#### Neal Payton

Name of Contact for Additional Information

#### npayton@tortigallas.com

E-mail address

NARRATIVE: The Gautier waterfront can be developed in the tradition of fishing villages, inspired by the fish camps that once occupied this area. The appeal of this "vernacular" style of housing will attract buyers who want something other than the typical high-rise condo.





Place or Topic

## DRAWING TYPE X Analytical Proposal

- \_\_ Immediate \_\_ Medium Term \_\_ Long Term

URBAN SCALE
Street, Blocks, Building
X Neighborhood, District, Corridor
Region

#### IMPLEMENTATION THROUGH

- Design
  Policy
  Management

#### Impervious Surface-Center

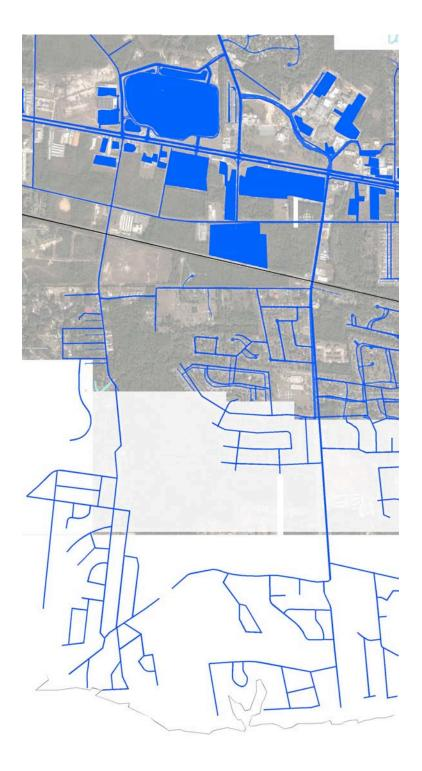
Drawing Title

October 17, 2005

#### Torti Gallas and Partners

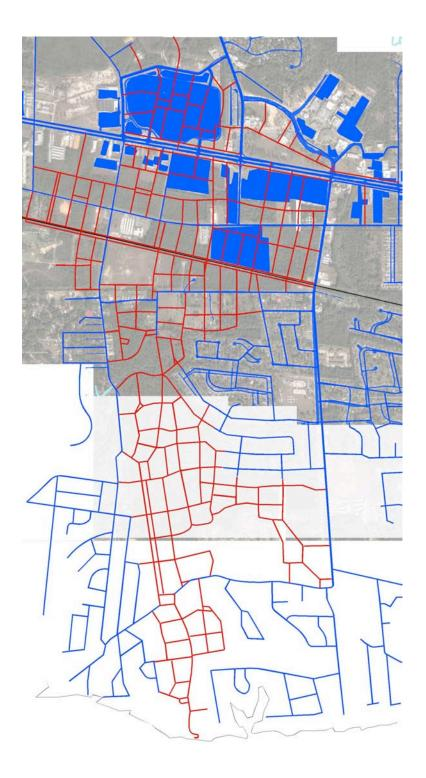
Name of Contact for Additional Information

## npayton@tortigallas.com E-mail address





|                 | Gautier   |
|-----------------|---|
| Place           | or Topic  |
| X               | ING TYPE<br>Analytical<br>Proposal  |
| =               | G<br>mmediate<br>Medium Term<br>Long Term   |
| -               | N SCALE<br>Street, Blocks, Building<br>Neighborhood, District, Corridor<br>Region |
| IMPLE<br>—<br>— | MENTATION THROUGH<br>Design<br>Policy<br>Management                               |
|                 |   |
|                 | ing Title   |
| Date            | of Contact for Additional Information   |





Place or Topic

#### DRAWING TYPE

X Proposal

#### TIMING

\_\_ Immediate \_\_ Medium Term X Long Term

URBAN SCALE
Street, Blocks, Building
Neighborhood, District, Corridor
Region

#### IMPLEMENTATION THROUGH

X Design
Policy
Management

Drawing Title

Date

Name of Contact for Additional Information

E-mail address





Place or Topic

#### DRAWING TYPE

X Proposal

#### TIMING

\_\_ Immediate \_\_ Medium Term X Long Term

URBAN SCALE
Street, Blocks, Building

X Neighborhood, District, Corridor
Region

IMPLEMENTATION THROUGH


X Design
Policy
Management

Drawing Title

Date

Name of Contact for Additional Information

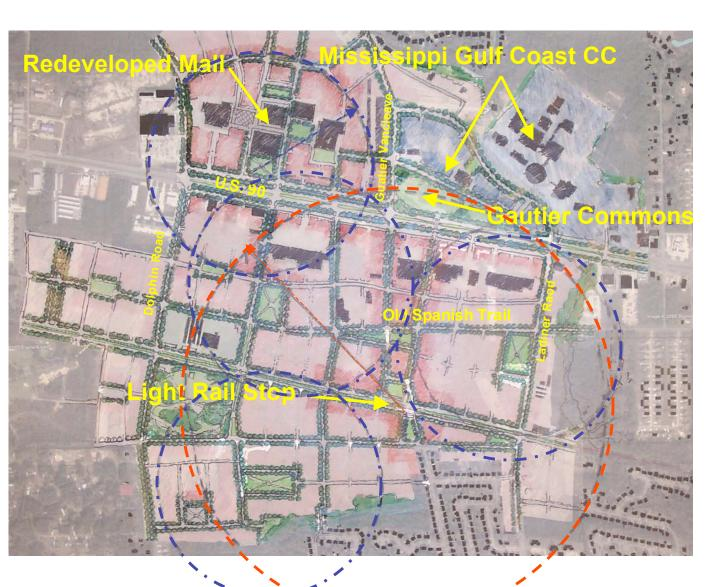
E-mail address





| Place or Topic                 |   |   |
|--------------------------------|---|---|
| DRAWING T<br>Analyti<br>Propos | cal   |   |
| TIMING Immed Mediur Long T     | n Term  |   |
|                                | Blocks, Building<br>orthood, District, Corridor |   |
| Design Policy                  |   |   |
| Drawing Title                  | 9   | - |
| Date                           |   | 7 |
| Name of Cont.                  | act for Additional Information                  | = |
| E-mail address                 |   | = |





DRAWING TYPE

#### \_ Analytical \_ Proposal

Place or Topic

#### TIMING

Immediate Medium Term

Long Term

URBAN SCALE
Street, Blocks, Building
Neighborhood, District, Corridor

#### IMPLEMENTATION THROUGH

\_\_ Design \_\_ Policy \_\_ Management

#### Plan of Gautier Center

Drawing Title

October 17, 2005

Neal Payton

Name of Contact for Additional Information

npayton@tortigallas.com

E-mail address

NARRATIVE: The redevelopment of Singing River Mall involves leaving the anchor stores but reweaving a network of streets through the property. Filling out land in front of Gulf Coast CC with educational and mixed-use structures will allow enclosure of a great civic space for the City.





Place or Topic

#### DRAWING TYPE

X Proposal

#### TIMING

\_\_ Immediate \_\_ Medium Term X Long Term

URBAN SCALE

Street, Blocks, Building
Neighborhood, District, Corridor \_\_ Neighbo \_\_ Region


## IMPLEMENTATION THROUGH X Design Policy Management

Drawing Title

Date

Name of Contact for Additional Information

E-mail address





Place or Topic

#### DRAWING TYPE

Analytical Proposal

TIMING

\_\_ Immediate \_\_ Medium Term \_\_ Long Term

URBAN SCALE

Street, Blocks, Building
Neighborhood, District, Corridor

## IMPLEMENTATION THROUGH X Design Policy Management

#### View of Gautier Commons

Drawing Title

October 17, 2005

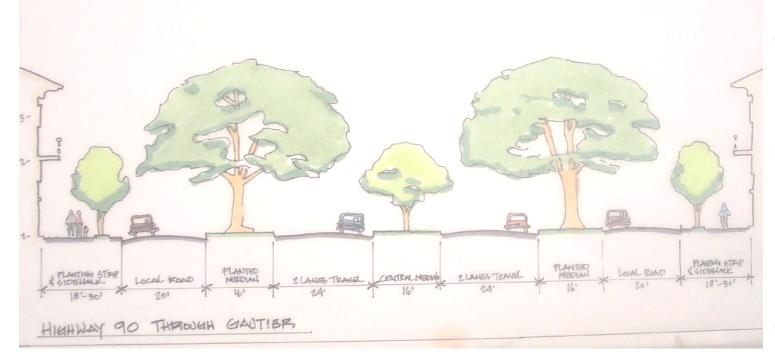
Neal Payton

Name of Contact for Additional Information

npayton@tortigallas.com

NARRATIVE: As the Mall is redeveloped and the Community College develops its front edge, a Civic Space will be created, a centerpiece for celebrations like the Mullet Festival, or for more casual recreation. Upon encountering this space the visitor will know that they have found the Center of Gautier







Place or Topic

#### DRAWING TYPE

Analytical
Proposal

#### TIMING

- \_\_ Immediate \_\_ Medium Term
- X Long Term

#### URBAN SCALE

- \_ Street, Blocks, Building Neighborhood, District, Corridor
- X Region

#### IMPLEMENTATION THROUGH

- Menagement

Date

Name of Contact for Additional Information

E-mail address

## Waterfront Village



#### Gautier

Place or Topic

#### DRAWING TYPE



#### TIMING

Immediate X Medium Term

\_ Long Term

#### URBAN SCALE

Street, Blocks, Building

Neighborhood, District, Corridor Region

#### IMPLEMENTATION THROUGH

X Design
Policy

Management

#### Sketch of "Fish Camp" Village

Drawing Title

October 17, 2005

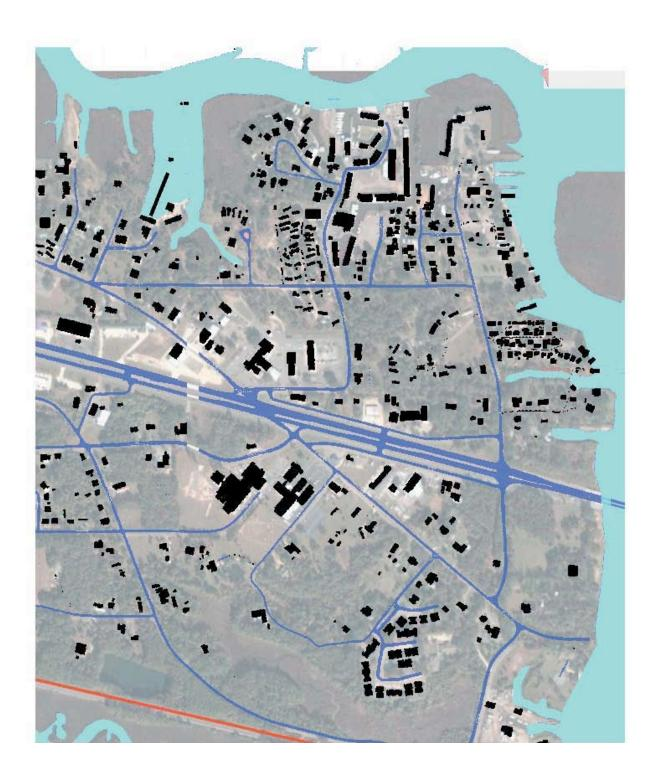
#### Neal Payton

Name of Contact for Additional Information

#### npayton@tortigallas.com

E-mail address

NARRATIVE: The Gautier waterfront can be developed in the tradition of fishing villages, inspired by the fish camps that once occupied this area. The appeal of this "vernacular" style of housing will attract buyers who want something other than the typical high-rise condo.





Place or Topic

#### DRAWING TYPE



Analytical Proposal

#### TIMING

\_\_ Immediate
\_\_ Medium Term
\_\_ Long Term

URBAN SCALE
Street, Blocks, Building
X Neighborhood, District, Corridor
Region

## IMPLEMENTATION THROUGH X Design Policy Management

#### Sketch of "Fish Camp" Village

Drawing Title

October 17, 2005

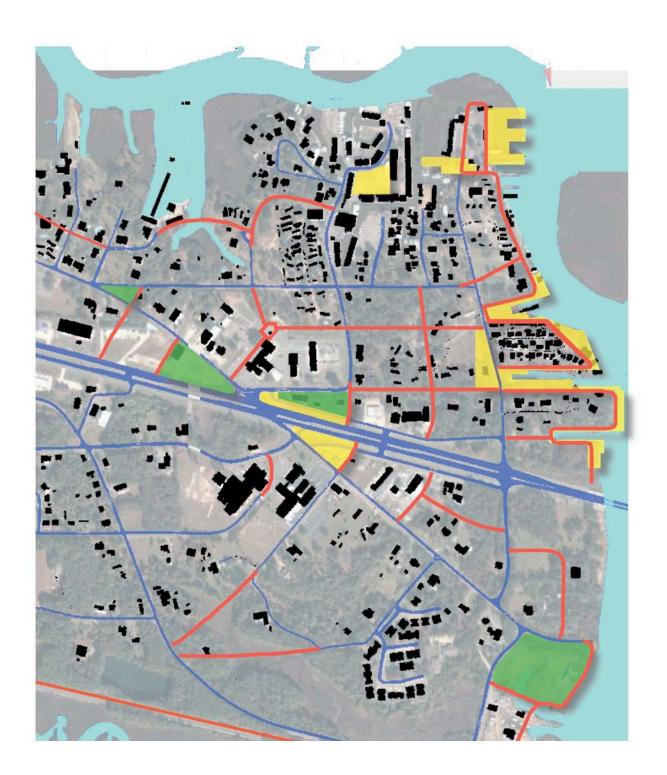
#### Neal Payton

Name of Contact for Additional Information

#### npayton@tortigallas.com

E-mail address

NARRATIVE: The Gautier waterfront can be developed in the tradition of fishing villages, inspired by the fish camps that once occupied this area. The appeal of this "vernacular" style of housing will attract buyers who want something other than the typical high-rise condo.





Place or Topic

#### DRAWING TYPE

X Proposal

#### TIMING

Immediate

Medium Term
Long Term

URBAN SCALE
Street, Blocks, Building
X Neighborhood, District, Corridor
Region

## IMPLEMENTATION THROUGH X Design Policy Management

#### Sketch of "Fish Camp" Village

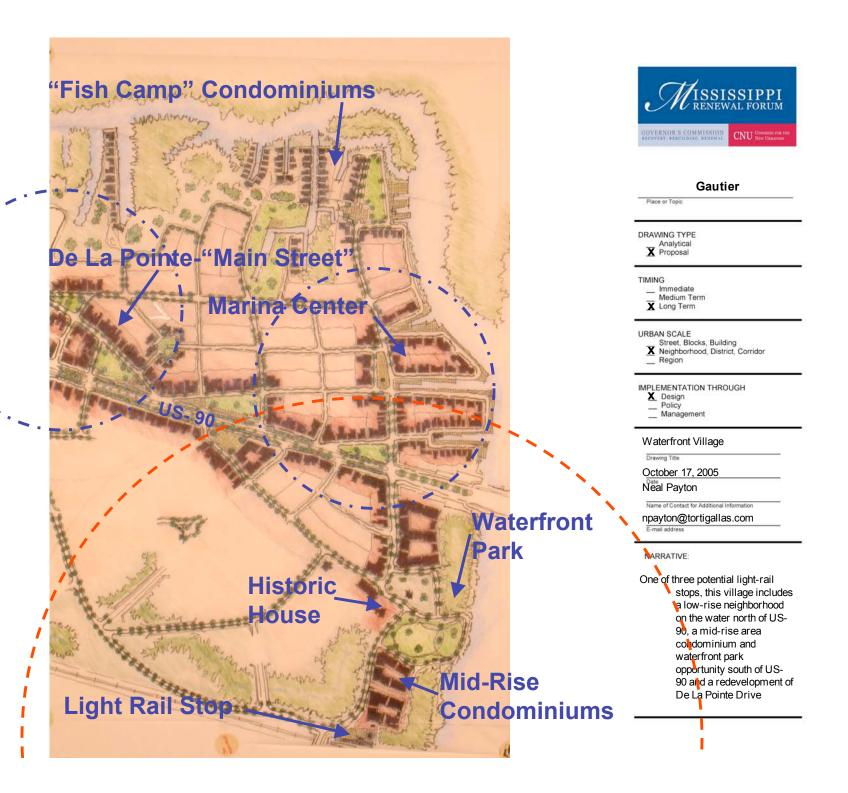
Drawing Title


October 17, 2005

#### Neal Payton

Name of Contact for Additional Information

## npayton@tortigallas.com E-mail address





Sketch of De La Pointe

Drawing Title

October 17, 2005

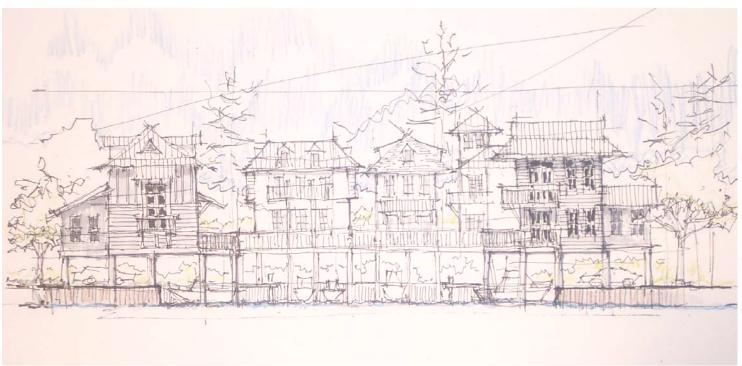
Bruce Tolar and Neal Payton

npayton@tortigallas.com E-mail address

NARRATIVE:

As De La Pointe Drive redevelops over time it can become a real "Main Street" with stores fronting the sidewalk, and residences or offices above. The street provides access to the City Park with views of Mary Walker Bayou







Place or Topic

#### DRAWING TYPE

Analytical Proposal

#### TIMING

Immediate
X Medium Term
Long Term

URBAN SCALE

Street, Blocks, Building
Neighborhood, District, Corridor

## IMPLEMENTATION THROUGH X Design Policy Management

#### Sketch of "Fish Camp" Village

Drawing Title

October 17, 2005

Bruce Tolar and Neal Payton

Name of Contact for Additional Information

npayton@tortigallas.com E-mail address

#### NARRATIVE:

The tradition of Gautier's fish camps has inspired a concept for occupying the water's edge at Mary Walker Bayou. Individual houses and can be freestanding or attached by a continuous boardwalk. Retail space can occupy the boardwalk level







#### RAWING TYPE

Analytical Proposal

#### MING

\_\_ Immediate
\_\_ Medium Term
\_\_ Long Term

RBAN SCALE
Street, Blocks, Building

X Neighborhood, District, Corridor
Region

## PLEMENTATION THROUGH X Design Policy Management

#### View of Waterfront Village

Drawing Title

October 17, 2005

Neal Payton

Name of Contact for Additional Information

npayton@tortigallas.com

E-mail address

#### NARRATIVE:

In keeping with the aspirations of Gauthier to develop ecotourism, the waterfront can be built in the vernacular tradition of fishing villages, inspired by the fish camps that once occupied this area.





#### DRAWING TYPE

Analytical Proposal

#### TIMING

\_\_ Immediate \_\_ Medium Term \_\_ Long Term

URBAN SCALE
Street, Blocks, Building
X Neighborhood, District, Corridor

#### IMPLEMENTATION THROUGH

X Design
Policy
Management

#### View of Waterfront Village

Drawing Title

October 17, 2005

Neal Payton

npayton@tortigallas.com

#### NARRATIVE:

In keeping with the aspirations of Gauthier to develop ecotourism, the waterfront can be built in the vernacular tradition of fishing villages, inspired by the fish camps that once occupied this area.

## **Shell Landing**



#### Gautier

Place or Topic

#### DRAWING TYPE



#### TIMING

\_ Long Term

URBAN SCALE
Street, Blocks, Building
X Neighborhood, District, Corridor \_ Region

#### IMPLEMENTATION THROUGH



Management

#### Sketch of "Fish Camp" Village

Drawing Title

October 17, 2005

#### Neal Payton

Name of Contact for Additional Information

#### npayton@tortigallas.com

E-mail address

NARRATIVE: The Gautier waterfront can be developed in the tradition of fishing villages, inspired by the fish camps that once occupied this area. The appeal of this "vernacular" style of housing will attract buyers who want something other than the typical high-rise condo.

To Sand Hill Crane Wildlife Refuge





#### Gautier

#### DRAWING TYPE

Analytical Proposal

#### TIMING

\_\_ Immediate X Medium Term Long Term

URBAN SCALE
Street, Blocks, Building
X Neighborhood, District, Corridor

#### IMPLEMENTATION THROUGH

X Design
Policy Management

#### Sand Hill Crane Village

Drawing Title

October 17, 2005

Neal Payton

Name of Contact for Additional Informat

npayton@tortigallas.com

NARRATIVE: Gautier has tremendous potential for growth in areas west of Gautier Center. A new set of neighborhoods linking Shell Landing's Main Street entry north to Sand Hill Crane Wildlife Refuge is organized around a central park and a cross axial stream valley





| Gautier  |  |  |  |
|--|--|--|--|
| Place or Topic   |  |  |  |
| DRAWING TYPE  Analytical Proposal  |  |  |  |
| TIMING Immediate Medium Term Long Term                                       |  |  |  |
| URBAN SCALE Street, Blocks, Building Neighborhood, District, Corridor Region |  |  |  |
| IMPLEMENTATION THROUGH Design Policy Management                              |  |  |  |
| Drawing Title  |  |  |  |
| Date   |  |  |  |
| Name of Contact for Additional Information                                   |  |  |  |
| E-mail address   |  |  |  |



## North Side



#### Gautier

Place or Topic

#### DRAWING TYPE



Analytical Proposal

#### TIMING



URBAN SCALE
Street, Blocks, Building
X Neighborhood, District, Corridor \_ Region

#### IMPLEMENTATION THROUGH

X Design
Policy

\_\_ Management

#### Sketch of "Fish Camp" Village

Drawing Title

October 17, 2005

#### Neal Payton

Name of Contact for Additional Information

#### npayton@tortigallas.com

E-mail address

NARRATIVE: The Gautier waterfront can be developed in the tradition of fishing villages, inspired by the fish camps that once occupied this area. The appeal of this "vernacular" style of housing will attract buyers who want something other than the typical high-rise condo.



GOVERNOR'S COMMISSION SECOVERY, RESULLIBING, RENEWAL

#### Gautier

Place or Topic

#### DRAWING TYPE

Analytical Proposal

\_\_ Immediate Medium Term X Long Term

URBAN SCALE
Street, Blocks, Building
Neighborhood, District, Corridor
Region

## IMPLEMENTATION THROUGH X Design Policy Management

#### \Neighborhood Structure

Drawing Title

October 17, 2005

Torti Gallas and Partners

Name of Contact for Additional Information

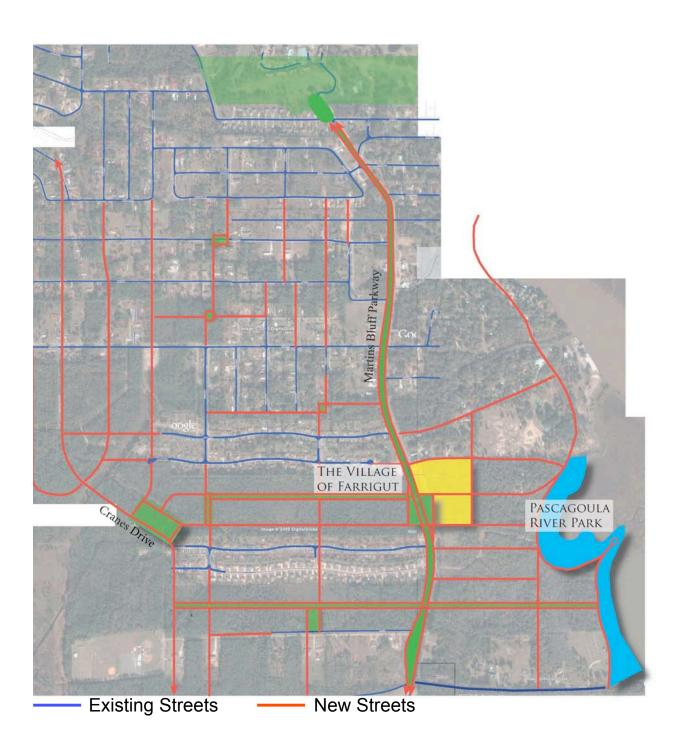
npayton@tortigallas.com E-mail address







| Place or Topic   |  |
|--|--|
| DRAWING TYPE  X Analytical Proposal  |  |
| TIMING Immediate Medium Term Long Term   |  |
| URBAN SCALE Street, Blocks, Building X Neighborhood, District, Corridor Region |  |
| IMPLEMENTATION THROUGH  Design Policy Management                               |  |
| Drawing Title  |  |
| Name of Contact for Additional Information                                     |  |
| E-mail address   |  |





Place or Topic

DRAWING TYPE

X Proposal

TIMING

\_\_ Immediate X Medium Term \_ Long Term

URBAN SCALE
Street, Blocks, Building
X Neighborhood, District, Corridor Region

IMPLEMENTATION THROUGH

X Design \_\_ Management

Diagram of Old and New Streets in North Side

October 17, 2005

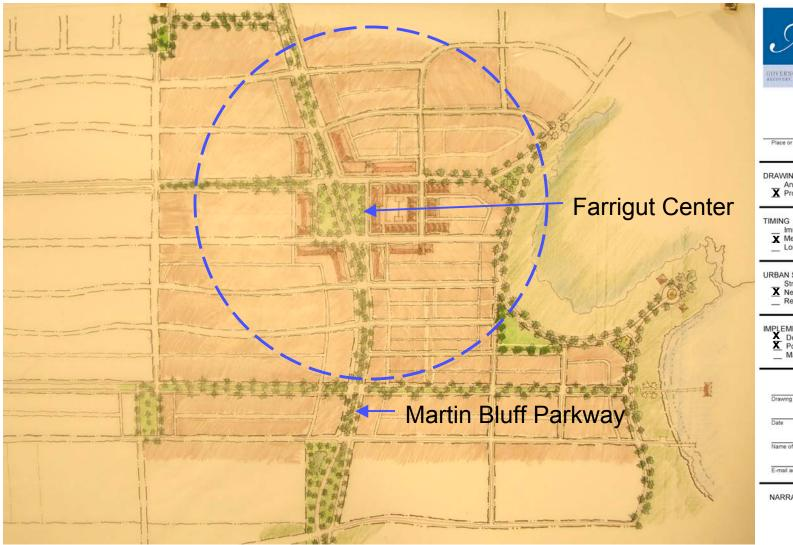
Neal Payton

Name of Contact for Additional Information npayton@tortigallas.com

E-mail address

NARRATIVE:

Relieving the dangerous and overcrowded conditions of Martin Bluff Road can be accomplished by reweaving a network of new streets within partially existing areas providing new lots for housing and greater interconnectivity. A new neighborhood center would provide convenience for the third of City residents who live north of I-10





Place or Topic

#### DRAWING TYPE

Analytical
Proposal

\_\_ Immediate
\_\_ Medium Term
\_\_ Long Term

URBAN SCALE
Street, Blocks, Building
X Neighborhood, District, Corridor
Region

IMPLEMENTATION THROUGH

X Design
Policy \_\_ Management

Name of Contact for Additional Information

E-mail address

# **Recommended Strategic Actions**

- •Develop shoreline in a manner consistent with the community's ecotourism goals.
- Create a viable Town Center;
- ·Establish new neighborhood centers,
- •Provide greater connectivity between new centers, proposed light rail stops and US-90.
- •Preserve and enhance and expand park lands to provide public access to water
- •Redevelop De La Pointe into a main street adjacent to the City Park
- Provide industrial and commercial development opportunities at I-10 and US-57

Waterfront Village
Gautier, Historiaph



# Recommended Strategic Actions

Gautier



# **Recommended Strategic Actions**

- •Gautier Center: Mall retrofit, frontage for the community college campus, Mullet Festival Town Common, light rail stop
- •Graveline Center and connection to public park on Mississippi Sound
- Farrigut Neighborhood Center
- •Ward 5 (north side): New connectivity and infill
- •New T.O.D./ greenfield development connected to Shell Landing
- •Greenway engagement with Sand Hill Crane Park

Waterfront Village Gautier, Hississippi



# Gautier Waterfront Village Goutier, Hississippi