

Bill Dennis (Team Leader)

Local Team:

Jeff Barnes Tom Howorth

Michael Reeves

Belinda Stewart

National Team: Bruce Donnelly Geoff Dyer Michael Mehaffy WHAT WE HEARD YOU SAY:

- Keep the small-town character, the architectural heritage and the natural beauty. Build on the arts character.
   Provide for growth while not destroying what makes Bay Saint Louis so liveable.
- Make the town more appealing and safer for bicycles and walking.
- Rebuild the great architectural heritage in a more hurricane-resistant form.
- Make the gateways and HWY 90 corridor more inviting and more compatible with the character of the town.



Bay Saint Louis		
Place or Topic		
DRAWING TYPE Analytical		
TIMING X Immediate X Medium Term X Long Term		
URBAN SCALE X Street, Blocks, E X Neighborhood, I X Region		
IMPLEMENTATION TI X Design Policy Management	HROUGH	
RECOMMENDA	ATION FIVE	
Drawing Title 17 October 200	5	
<sub>Date</sub> Bill Dennis		
Name of Contact for Additi		
bill@bdennis.c E-mail address	<u>om</u>	
NARRATIVE:		
Consider area	onosifio	

Consider area-specific design actions.



Keep the rich local traditions alive, including architectural character, scale and natural context





## Bay Saint Louis

Place or Topic

DRAWING TYPE X Analytical Proposal

TIMING X Immediate

Medium Term

\_\_\_\_ Long Term

URBAN SCALE X Street, Blocks, Building Neighborhood, District, Corridor Region

## 

#### The Heritage of Bay Saint Louis

Drawing Title 17 October 2005

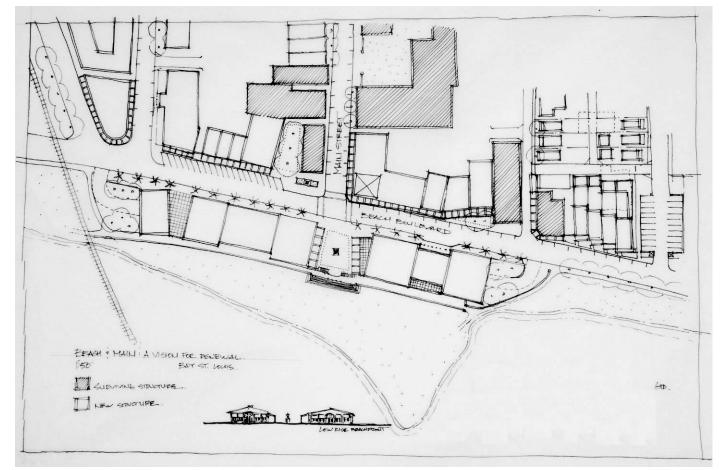
Date Bill Dennis Name of Contact for Additional Information

bill@bdennis.com E-mail address

#### NARRATIVE:

Bay Saint Louis combines an extraordinary natural setting with a rich architectural tradition, and a very lively arts scene. The challenge will be to build upon this character while managing outside pressures, and make the town an even better place to live.







Place or Topic

DRAWING TYPE Analytical X Proposal

TIMING

\_\_\_ Immediate X Medium Term X Long Term

URBAN SCALE X Street, Blocks, Building X Neighborhood, District, Corridor \_ Region

IMPLEMENTATION THROUGH X Design Policy Policy
Management

#### RECOMMENDATION ONE

Drawing Title 17 October 2005

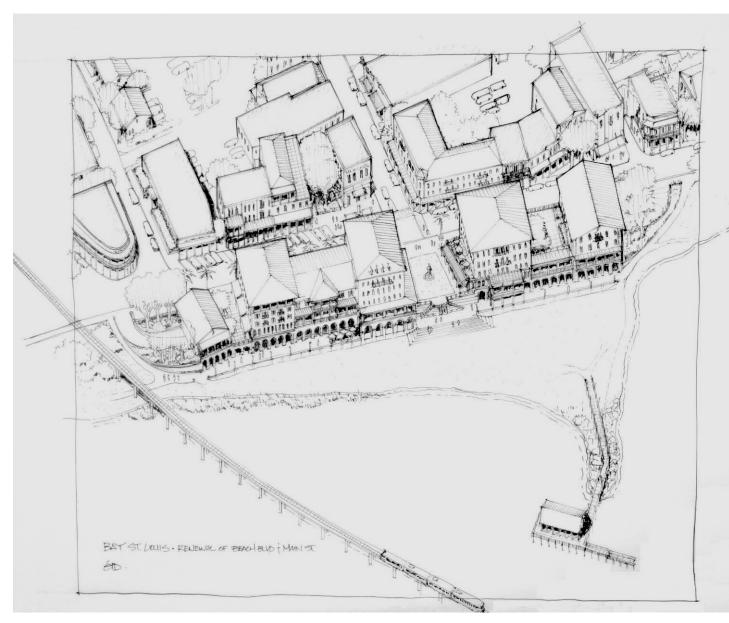
Date Bill Dennis Name of Contact for Additional Information

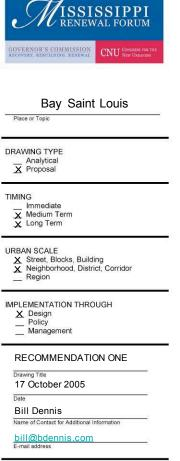
bill@bdennis.com E-mail address

#### NARRATIVE:

Rebuild and enhance the downtown, Old Town and beachfront areas, with attractive new civic spaces and amenities.

Rebuild existing downtown buildings, and add new buildings with local character and scale





NARRATIVE:

Rebuild and enhance the downtown, Old Town and beachfront areas, with attractive new civic spaces and amenities.

Make the waterfront a great public amenity, including piers that accommodate public events



Enhance the Old Town area with space for public events and markets, and facilities for artists





Place or Topic

DRAWING TYPE Analytical X Proposal

TIMING \_\_\_ Immediate X Medium Term X Long Term

URBAN SCALE X Street, Blocks, Building X Neighborhood, District, Corridor \_ Region

IMPLEMENTATION THROUGH X Design Policy -Management

#### RECOMMENDATION ONE

Drawing Title 17 October 2005

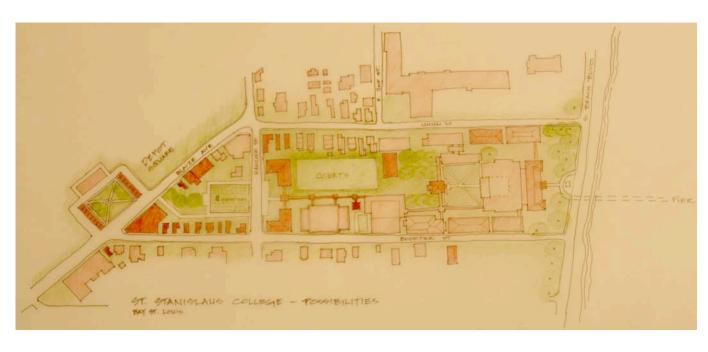
Date Bill Dennis Name of Contact for Additional Information

bill@bdennis.com E-mail address

#### NARRATIVE:



## Rebuild damaged facilities like St. Stanislaus College in a compatible, well-researched local architectural character





## Bay Saint Louis

Place or Topic

DRAWING TYPE Analytical X Proposal

TIMING

X Medium Term X Long Term

URBAN SCALE X Street, Blocks, Building X Neighborhood, District, Corridor \_ Region

IMPLEMENTATION THROUGH X Design Policy Management

#### RECOMMENDATION ONE

Drawing Title 17 October 2005

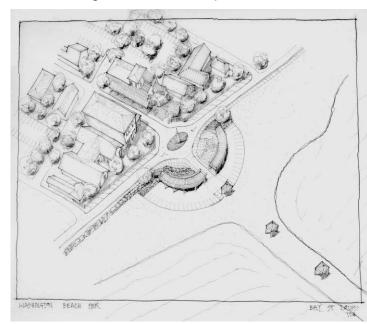
Date Bill Dennis Name of Contact for Additional Information

bill@bdennis.com E-mail address

#### NARRATIVE:



Rebuild piers and peninsulas as public amenities and neighborhood focal points





## Bay Saint Louis

Place or Topic

DRAWING TYPE Analytical X Proposal

TIMING Limmediate

URBAN SCALE X Street, Blocks, Building X Neighborhood, District, Corridor \_ Region

IMPLEMENTATION THROUGH X Design Policy Manage Management


#### RECOMMENDATION ONE

Drawing Title 17 October 2005

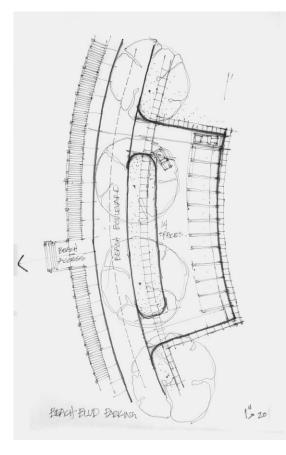
Date Bill Dennis Name of Contact for Additional Information

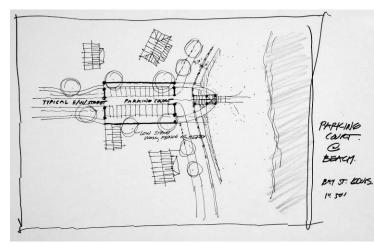
bill@bdennis.com E-mail address

NARRATIVE:



## Create dispersed or hidden areas for parking







## Bay Saint Louis

Place or Topic

DRAWING TYPE Analytical X Proposal

TIMING

\_\_\_ Immediate X Medium Term X Long Term

URBAN SCALE X Street, Blocks, Building X Neighborhood, District, Corridor \_ Region

IMPLEMENTATION THROUGH X Design Policy \_\_\_\_ Policy \_\_\_\_ Management

RECOMMENDATION ONE

Drawing Title 17 October 2005

Date Bill Dennis Name of Contact for Additional Information

bill@bdennis.com E-mail address

#### NARRATIVE:



Identify and strengthen neighborhood centers and their connections



## Bay Saint Louis

Place or Topic

DRAWING TYPE Analytical X Proposal

TIMING Immediate X Medium Term X Long Term

URBAN SCALE X Street, Blocks, Building X Neighborhood, District, Corridor Region

IMPLEMENTATION THROUGH X Design Policy Management

#### RECOMMENDATION TWO

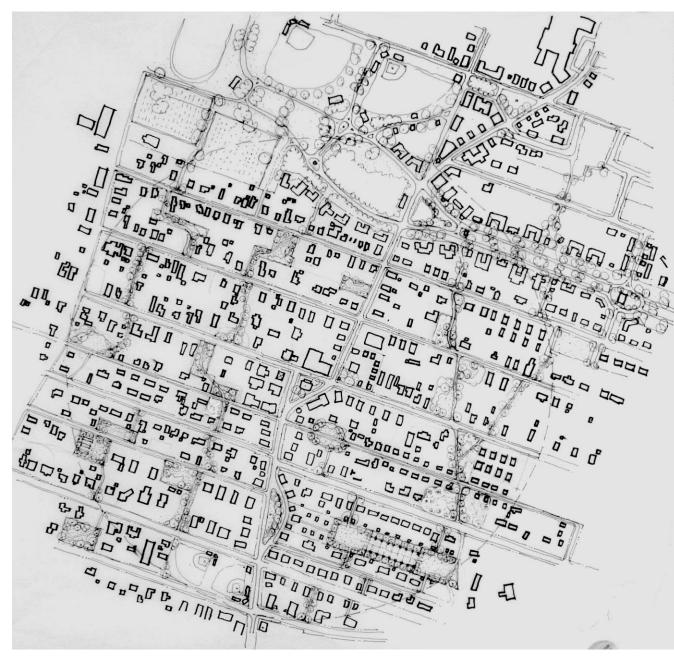
Drawing Title 17 October 2005

Date Bill Dennis Name of Contact for Additional Information

bill@bdennis.com E-mail address

NARRATIVE:

Create a network of walkable streets and greenspaces that ties together existing centers.



Create a connecting network of walkable streets and greenspaces



### Bay Saint Louis

Place or Topic

DRAWING TYPE Analytical X Proposal

TIMING Immediate X Medium Term X Long Term

URBAN SCALE X Street, Blocks, Building X Neighborhood, District, Corridor Region

IMPLEMENTATION THROUGH X Design Policy Management

#### **RECOMMENDATION TWO**

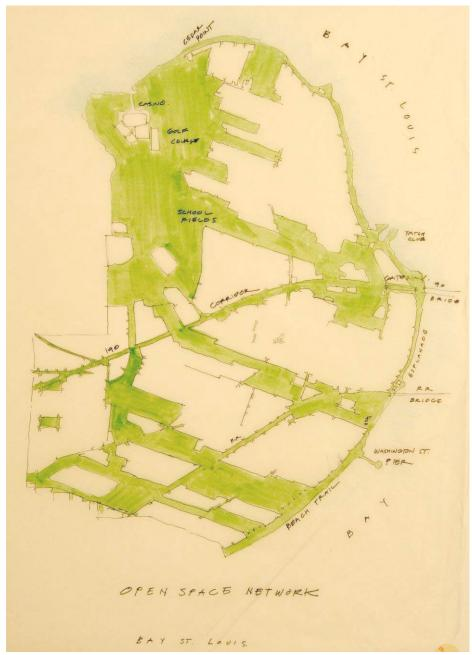
Drawing Title 17 October 2005

Date Bill Dennis Name of Contact for Additional Information

bill@bdennis.com E-mail address

NARRATIVE:

Create a network of walkable streets and greenspaces that ties together existing centers.



Use low-lying and unbuilt land to create a greenspace network



Place or Topic

DRAWING TYPE Analytical X Proposal

TIMING

\_\_\_ Immediate X Medium Term X Long Term

URBAN SCALE X Street, Blocks, Building Neighborhood, District, Corridor \_ Region

IMPLEMENTATION THROUGH X Design Policy Management

#### RECOMMENDATION TWO

Drawing Title 17 October 2005

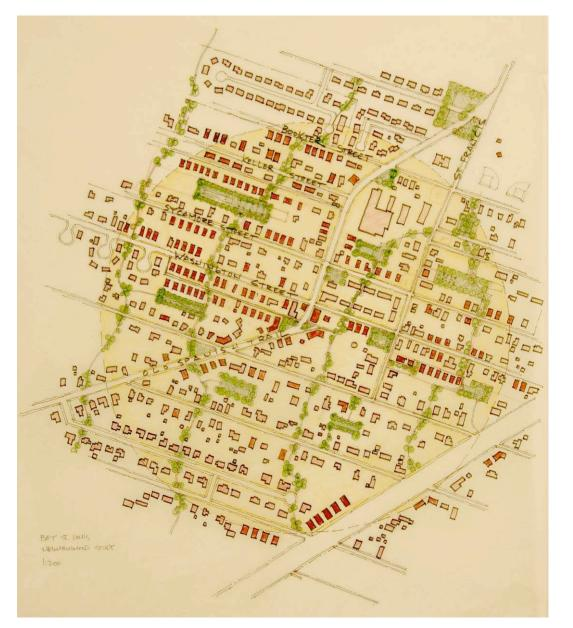
Date Bill Dennis

Name of Contact for Additional Information

bill@bdennis.com E-mail address

NARRATIVE:

Create a network of walkable streets and greenspaces that ties together existing centers.





Place or Topic

DRAWING TYPE Analytical Proposal

TIMING Immediate X Medium Term X Long Term

BAN SCALE

URBAN SCALE X Street, Blocks, Building X Neighborhood, District, Corridor Region

IMPLEMENTATION THROUGH X Design Policy Management

#### RECOMMENDATION TWO

Drawing Title 17 October 2005

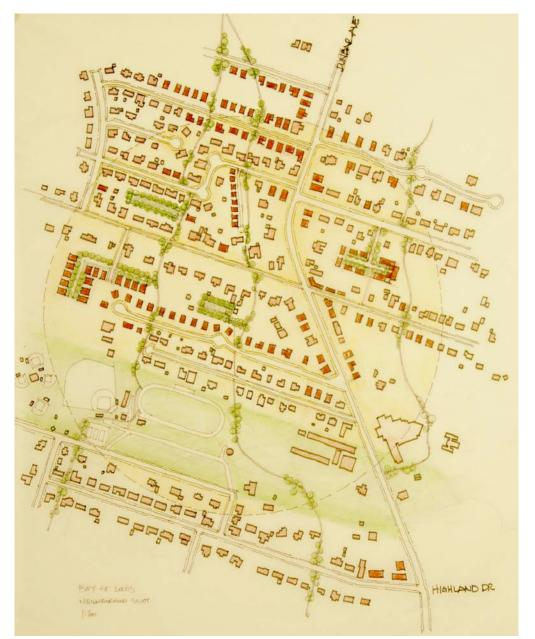
Date Bill Dennis Name of Contact for Additional Information

bill@bdennis.com E-mail address

NARRATIVE:

Create a network of walkable streets and greenspaces that ties together existing centers.

# Add infill homes to strengthen centers and to replace homes in unbuildable locations (Old Spanish Trail Area)





Place or Topic

DRAWING TYPE Analytical Proposal

TIMING \_\_\_ Immediate

X Medium Term X Long Term

URBAN SCALE X Street, Blocks, Building X Neighborhood, District, Corridor Region

IMPLEMENTATION THROUGH X Design Policy Management

#### RECOMMENDATION TWO

Drawing Title 17 October 2005

Date Bill Dennis

Name of Contact for Additional Information

bill@bdennis.com E-mail address

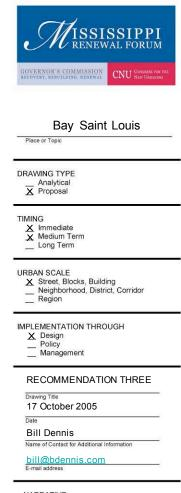
NARRATIVE:

Create a network of walkable streets and greenspaces that ties together existing centers.

# Add infill homes to strengthen centers and to replace homes in unbuildable locations (Highland Drive area)



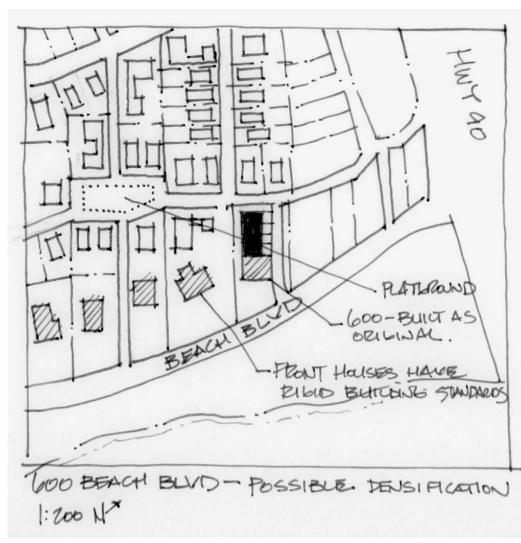
Add backbuildings to rebuilt "front-line" homes, to help defray the cost of upgraded rebuilding




NARRATIVE:

Rebuild the existing historic beachfront homes in a more hurricane-resistant form, and build additional resistant homes behind them.








Add backbuildings to rebuilt "front-line" homes, to help defray the cost of upgraded rebuilding

Rebuild the existing historic beachfront homes in a more hurricane-resistant form, and build additional resistant homes behind them.



Add backbuildings to rebuilt "front-line" homes, to help defray the cost of upgraded rebuilding and to provide additional reasonably-priced homes near the beach



#### NARRATIVE:

Rebuild the existing historic beachfront homes in a more hurricane-resistant form, and build additional resistant homes behind them.



Create a new "front door", in the character of Bay Saint Louis, at Main and HWY 90





## Bay Saint Louis

Place or Topic

DRAWING TYPE Analytical Proposal

TIMING \_\_\_\_ Immediate \_\_\_\_ Medium Term X Long Term

URBAN SCALE X Street, Blocks, Building X Neighborhood, District, Corridor X Region

IMPLEMENTATION THROUGH X Design Policy Management

#### RECOMMENDATION FOUR

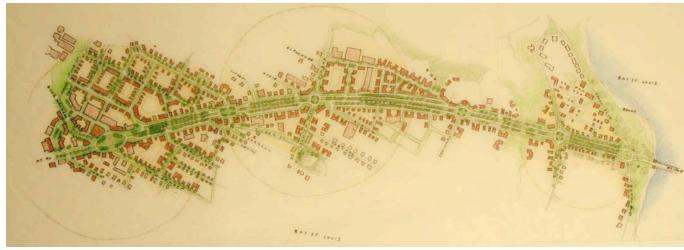
Drawing Title 17 October 2005

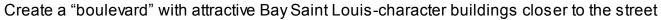
Date Bill Dennis Name of Contact for Additional Information

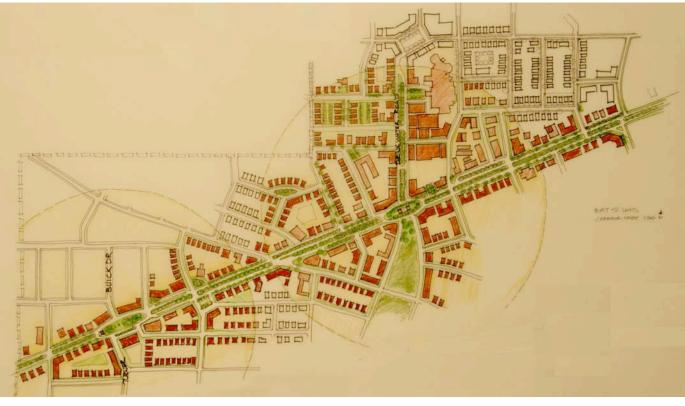
bill@bdennis.com E-mail address

#### NARRATIVE:

Create a new "front door" by reconfiguring the Hwy 90 approach, and adding a new civic space.









Place or Topic

DRAWING TYPE Analytical X Proposal

TIMING \_\_\_ Immediate \_\_\_ Medium Term

X Long Term

URBAN SCALE X Street, Blocks, Building X Neighborhood, District, Corridor X Region

IMPLEMENTATION THROUGH X Design Policy Management

#### RECOMMENDATION FOUR

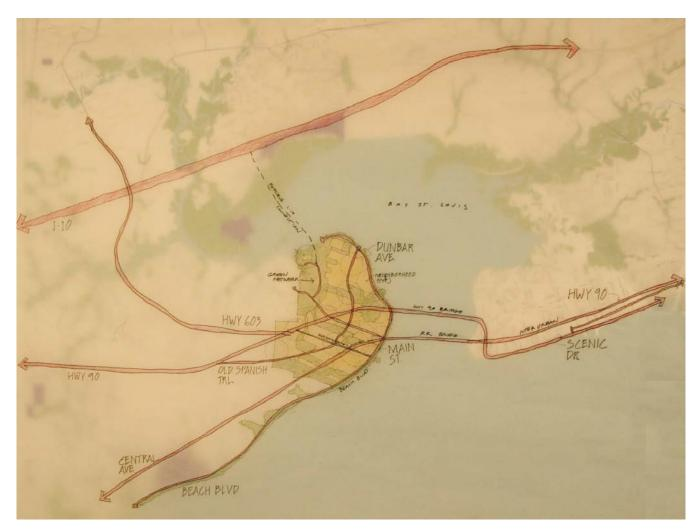
Drawing Title 17 October 2005

Date Bill Dennis Name of Contact for Additional Information

bill@bdennis.com E-mail address

NARRATIVE:

Create a new "front door" by reconfiguring the Hwy 90 approach, and adding a new civic space.



Consider an alternate approach to town from the Diamondhead interchange.



## Bay Saint Louis

Place or Topic

DRAWING TYPE Analytical X Proposal

TIMING Immediate Medium Term X Long Term

URBAN SCALE X Street, Blocks, Building X Neighborhood, District, Corridor X Region

IMPLEMENTATION THROUGH X Design Policy Management

#### RECOMMENDATION FOUR

Drawing Title 17 October 2005

Date Bill Dennis Name of Contact for Additional Information

bill@bdennis.com E-mail address

#### NARRATIVE:

Create a new "front door" by reconfiguring the Hwy 90 approach, and adding a new civic space.

## DESIGN ACTIONS:

- Rebuild and enhance the downtown, Old Town and beachfront areas, with attractive new civic spaces and amenities.
- Create a network of walkable streets and greenspaces that ties together existing centers.
- Rebuild the existing historic beachfront homes in a more hurricane-resistant form, and build additional homes behind them.
- Create a new "front door" by reconfiguring the Hwy 90 approach, and adding a new civic space.



Bay	Saint Louis
Place or Topic	
DRAWING TYPE Analytical	
TIMING X Immediate X Medium Te X Long Term	erm
URBAN SCALE X Street, Blo X Neighborh X Region	cks, Building ood, District, Corridor
IMPLEMENTATIO X Design Policy Managem	
RECOMME	NDATION FIVE
Drawing Title 17 October	2005
Date	
Bill Dennis	r Additional Information

Consider area-specific design actions.

## **POLICY ACTIONS:**


- Change zoning and coding to build desirable new features, to enhance local character, and to enhance economic vitality.
- Create a new "Rebuilding Resource Center" that will distribute design, construction and finance information including historic construction information.
- Develop a long-term affordable housing strategy.

RECOVER	NOR'S COM	IMISSION G. RENEWAL	CNU CONGRESS NEW URBA	FOR THE NISM
	Bay	Saint	Louis	
Place	or Topic			
_ A	NG TYPE nalytical roposal			
N	i nmediate ledium Te ong Term	erm		
XS	SCALE treet, Bloo leighborho legion		ng ct, Corridor	
x	/IENTATIO Design Policy Manageme		UGH	
RE	COMME	NDATIO	ON FIVE	
	<sup>g Title</sup> October	2005		
Date	Dennis			_
			nformation	-

Take policy actions needed to implement the plans.

## MANAGEMENT ACTIONS:

- Place emergency shelter in the actual locations where residents will return, and in configurations suitable for the future
- Provide awards and funds to modest projects that add to the character of the street or public space.



URBAN SCALE X Street, Blocks, Building X Neighborhood, District, Corridor \_ Region

IMPLEMENTATION THROUGH Design Policy X Management

#### RECOMMENDATION SIX

Drawing Title 17 October 2005

Date Bill Dennis

Name of Contact for Additional Information

bill@bdennis.com E-mail address

#### NARRATIVE:

Take management actions needed to implement the plans.